STEVE AUSTIN
100 WEST 1<sup>ST</sup> STREET
MT. PLEASANT

903-577-6763



CHAIRMAN COURTHOUSE TEXAS 75455

FAX 903-577-9047

October 29, 2015

#### **JUDGE LEE, COMMISSIONERS:**

The Titus County Historical Commission is requesting that the Commissioner's Court approve the purchase of 5 (five) Bankhead Highway Historic Route signs for placement at strategic points along the old "Broadway of America". I have included an article by Hudson Old which shows one sign already in place. Also, you will find an example of the "BH Historic Route" sign. The 18" x 24" reflective sign is \$40 with Tax Number. I would add our order to those already being processed by Mr. Truitt. This will get them to us in the quickest manner.

5 signs @ \$40 ea. = \$200

Respectfully submitted'

Steve Austin; TCHC/Ch.

RECEIVED

OCT 2 9 2015

TITUS COUNTY JUDGE

# JOURNAL

ptember 2015 - 209 N. Jefferson - Mt. Pleasant, TX 75455 - (903)577-8245 - \$1.50

HISTORIC

ROUTE

Play me, & Mit. Pleasant Main Street Commander

Jacob Haiffeld, Chy Manager Wilke A

and Mayor Paul Merkwelher pure with

### Bankhead Highway across Texas funnels historic tour through Greater Geezerplex

An innovative Texas Historic Commission (THC) tourism initiative linking towns the breadth of the state will channel a stream of vintage car collectors through Mt. Pleasant on the 100th anniversary of the passage of Alabama Senator John H. Bankhead's Federal Aid Highway Act of 1916.

Members of the Antique American Independent Auto Association (AAIAA) organizing the 850-mile four-day April cruise from Texarkana to El Paso are the elite among gear heads. Google AAIAA and you'll find them booking no custom cars, no modifreds, no street rods, rat rods or low boys for the tour

Registration opens October 1.

"Vintage cars should be in keeping with the two lane Bankhead Highway era for 1925 to 1955 cars which predated the interstate system," said AAIAA Commander Dale Truitt, While mechanical modifications are acceptable, "all cars and trucks must appear original from the will be behind the wheels of ers back in the day," said Mr. station wagon he was in when outside."

Chrysler products are being and Hudsons. accepted, the core AAIAA members coming through



AAIAA Commander Dale Truitt and his Studebaker station wagon made the pages of Texas Highways when the man organizing the Centennial tour on the Bankhead Highway came to Mt. Vernon's first Bankhead Film Festival For information on the April ride across Texas, Google AAIAA.

Pierce-Arrows and Packards, Truitt, a retired A&M engi- Texas Highways caught up and Big Spring, the THC While Ford, GM and Grahams, Kaisers, Tuckers neering professor trying to with him earlier this summer

American car manufactur- or the gleaming Studebaker

"There were a gillion the drive in his Golden Hawk Film Festival in Mt. Vernon.

decide whether he'll make at the first annual Bankhead

Along with Weatherford selected Mt. Vernon as one

(See Bankhead, Page 8)

#### (Bankhead, From Page 9)

of three pilot cities working with Patrick McMillan &Associates, a San Antonio conulting firm helping promote the Bankhead Highway.

"It can be anything," said Mr. McMillan. "If you've got a community bingo game, make it Bingo on the Bankhead. If there's an already established destination that's 10 miles off the route, instead of a ribbon of highway include it as a draw along a broader Bankhead corridor.

THC researchers who spent two years surveying the route identified 2,700 roadrelated relics from bridges to the period architecture of gas stations, motels and business districts, many much as they were when roadways like the Bankhead funneled traffic through town along Texas Main Streets.

The key to the state plan is branding the Bankhead Highway name into towns along the route.

"It's about time," said retired Professor Truitt, the workhorse organizing the 100th Anniversary Tour. "In terms of historic significance, the Bankhead's bigger than (See Bankhead, Page 18)

Route 66."

Bankhead historian Dan Smith's book, Texas Highway 1 - The Bankhead Highway in Texas, describes the "Good Roads" movement that led to passage of federal legislation and development of the Bankhead Highway.

"It's the stuff every Texas school kid needs to know about the significance of transportation, the relationship between roads and economic development," said Mr. Truitt, whose organization will be printing and distributing a two-page synopsis of Dan Smith's work for distribution to chambers, city councils and school districts prior to the club's Texas tour.

According to the 5-page Texas Highways write up Mt. Vernon scored with its first Bankhead event, the Franklin County Museum location previously known as the restored home of a confederate veteran is now the Colonel Clay Thruston Bankhead Highway Visitors Center.

The idea is bigger than the individual tourism assets of towns along the route, said Donna McFarland, an orga-



### Only imagination limits Bankhead marketing potential

By HUDSON OLD Journal Publisher

Travelers along the historic Bankhead Highway can count Clinic Pharmacy having in stock Dr. Tichenor's Original 1864 Formula All-Natural Peppermint Mouthwash as their journey leads them to a convenient stop with head in parking on the way through Mt. Pleasant. Formulated in New Orleans for more than 150 years,

Dr. Tichenor's is a powerful blend of peppermint oil, saccharum carbonate and purified water, a concentrate for making 48 ounces of breath freshening mouthwash, a product worthy of having on hand just to read the label. Coming in at 70 percent alcohol, the label advises against accidentally swallowing the undiluted 140-proof product. Not recommended for children under 6 years

of age, "adult supervision required for use by children over 6," the label reads. Remember, friends, its available on the Bankhead in Mt. Pleasant!

(And my point, if I have one, which I do, this state-backed initiative to promote historical tourism along the Bankhead is a fine opportunity to turn a promotion into fun linking people and places along an 850-mile ribbon of road connecting Texans in ways we haven't thought of yet.)





(Bankhead, From Page 9) nizer of last summer's Mt. Vernon Bankhead Film Festival


"The bigger idea is the collective draw of all of the assets in every lown mong the route mat make it at desunation for storic lourism she said.

The significance of the Bankhead Act was the federal money mai got the states in gear building roads. Professor Truitt said. The larger federal initiative was construction of an all-weather road spanning the continent.

"W a rassed in 1916. one of a quanty ing requirements 'el Betting federal money was having a state higher department." Profester amitt said.

go the message, i orerunner to he Texas Department of Transportation (TxDOT), the Texas Highway Department came to life in 1917 with a mandate to "get the farmer out of the mud."

Surveys defining the route for Texas 1 from El Paso to



The Texas Historical Commission (dentified 2.700 landmarks associated with the Bankhead Highway, like this old bridge west of Texarkana.

Texarkana began connecting one-time wagon trails today including segments of US 67. US 80, interstates 10, 20 and 30 and Main Streets through dozens of towns including Sulphur Springs, Mt. Verren Vanheid, Mt. Pleasant e Austin egistature Cookville and Omaha on 4s way east to Texarkana.

Weave in tales of rival communities gunning for designation on the Bankhead and the marketing concept gets bigger. Some of the earliest maps put together by promoters showed the Bankhead dipping south out of Sulphur Springs more or less follow-

ing the current route of Texas 11 through Winnsporo, Pittsburg, Daingerfield, Hughes Springs and Linden before bearing north into Texarkana.

Signage then and signage rew is among the first orders of Fusiness, Professor Truitt said a thought that for the moment has supped by the state. Word is, it was writer Dan Smith who researched and found the original design of Bankhead Highway markers, then found a manufacturer to reproduce them. Professor Truitt's peddling them for \$40 a copy along with whole-

versary of the highway act.


proved the signs.

tion," Professor Truitt said.

the East Texas Journal office road from town out to U.S. is in an old 1890s storefront 67.

sale T-shirts and coffee mugs on Jefferson, the route of the celebrating the 100th anni- Bankhead through Mt. Pleasant. Our sign went up the There's a small catch day Professor Truitt and felabout signage - TxDOT, low AAIAA member Royce the ruler of Texas highways "Bud" Hudgins of Gilmer and right of ways, hasn't ap- came in to advance the cause.

Coming from Winfield, "So we're looking for the Bankhead came along individuals and businesses modern FM 899 to Fergualong the route who want to son Road, veered onto West put them up as both a direc- 1st at O'Tyson and came into tional aid for travelers and the business district along the recognition of the historic south side of the courthouse. significance of their loca- Turning north on Jefferson it went to 16th, turned east and As luck would have it, followed what's now a back

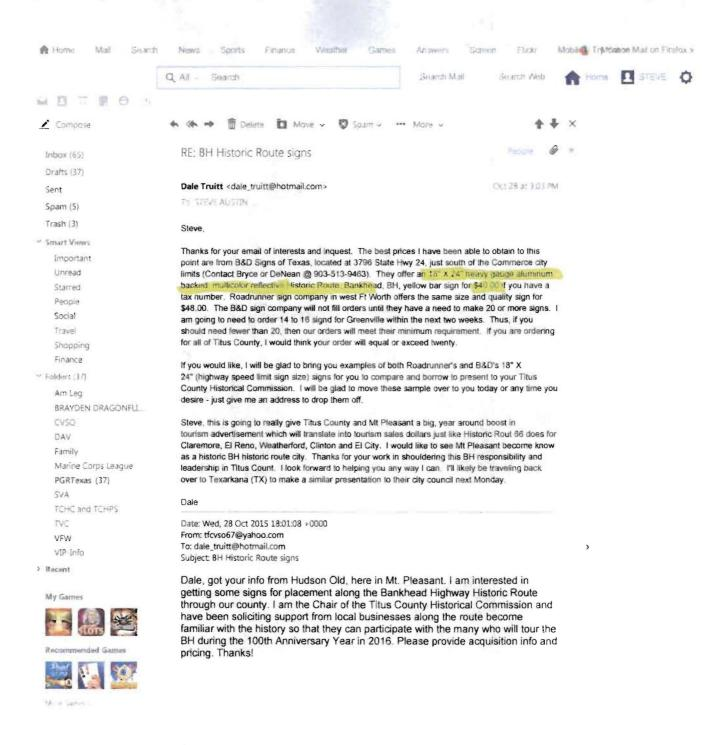


## HISTORIC

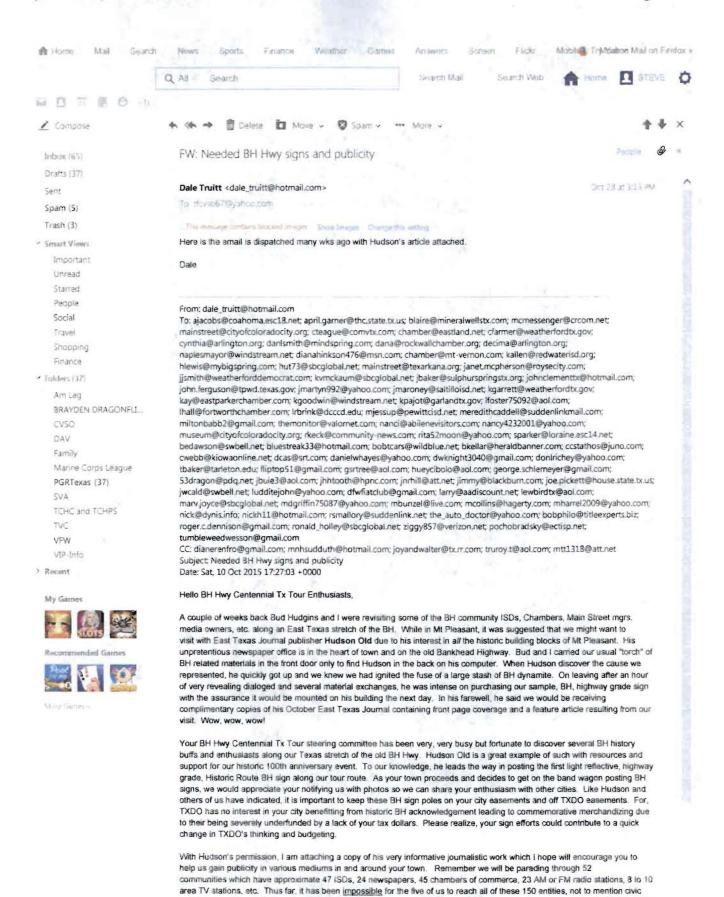
Bankhead

**Highway** 

ROUTE



BH+Log Bieg



and historic clubs wanting and needing BH Hwy Tour presentations. We would like to reach all of these resources to help share with your citizens knowledge about the historic BH Hwy and the our tour of celebration - but we need your help. As time

Again, our hats are off for the leadership Hudson Old has provided in publicizing our BH 100th anniversary celebration with NE

https://us-mg5.mail.yahoo.com/neo/launch?.rand=cehhm9pg3oq32

permits, we will try to schedule more and more visits and interviews.

Texas citizens in Titus County. THANKS Hudson - you are a real winner!!!